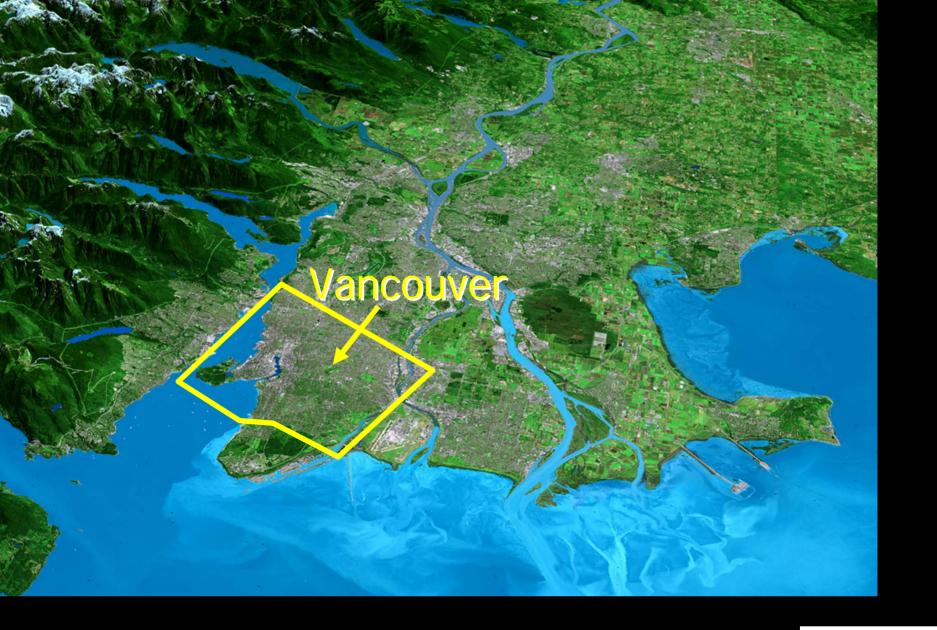
ACHIEVING VANCOUVER URBANISM



DEVELOPMENT PROCESS CASE STUDIES

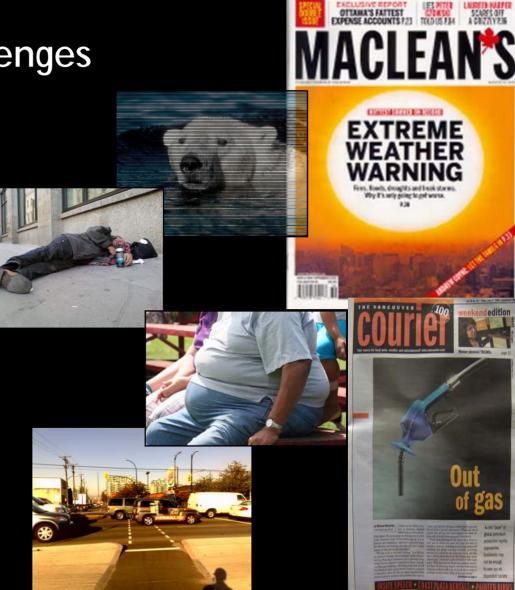






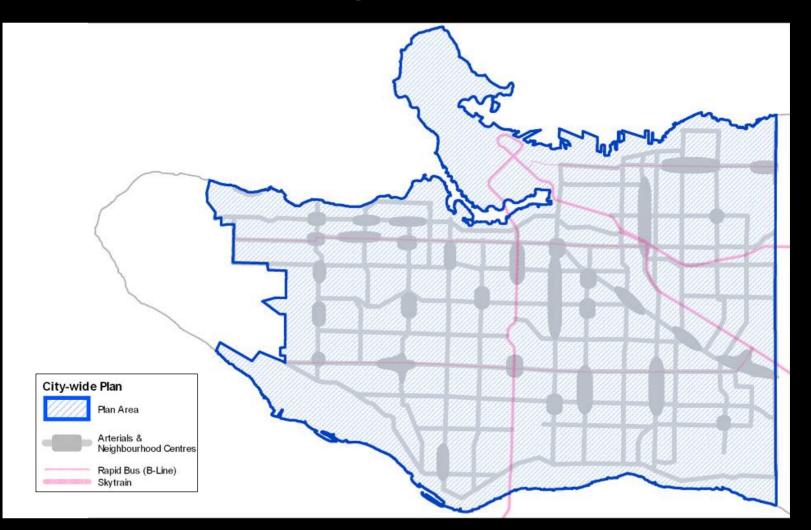
A Convergence of Challenges

- Climate change and resource depletion
- Housing Affordability and Homelessness
- Car-dependence
- Urban health
- Population growth and change





Towards a City-wide plan





1.0 Urbanism Context2.0 The Creative Process3.0 Achieving Quality






1.0 Urbanism Context

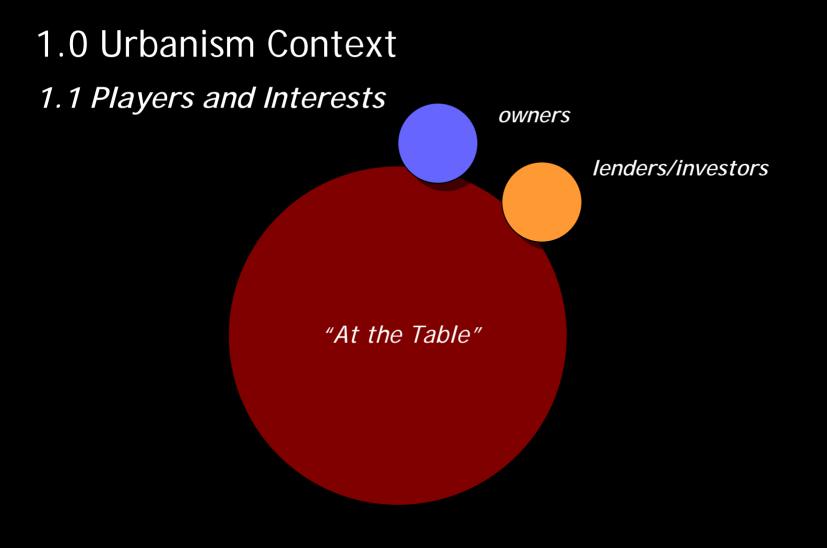
1.1 Players and Interests
1.2 Setting the Stage
1.3 Urban Systems
1.4 Urbanism Principles
1.5 Meaningful Advice
1.6 Regulatory Tools



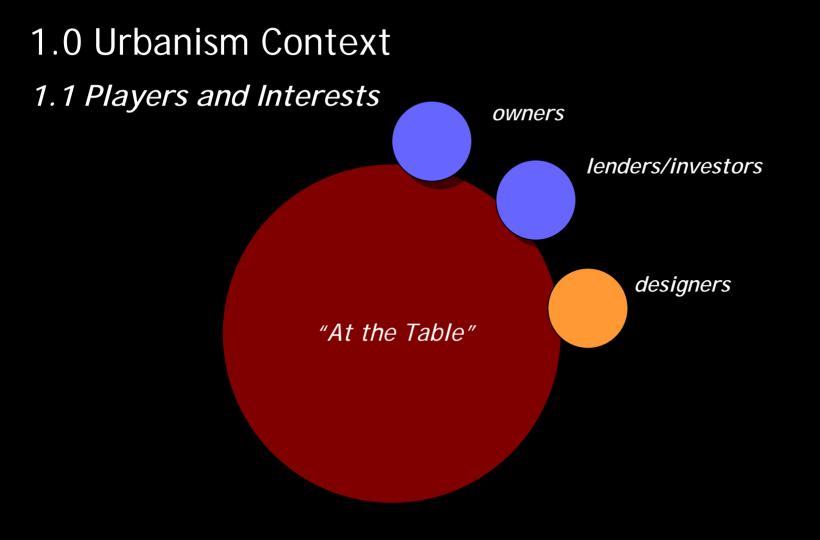




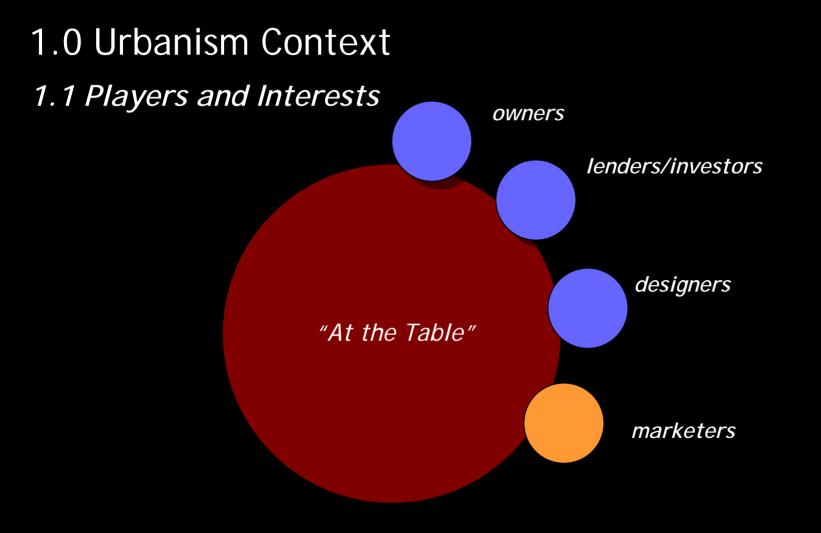




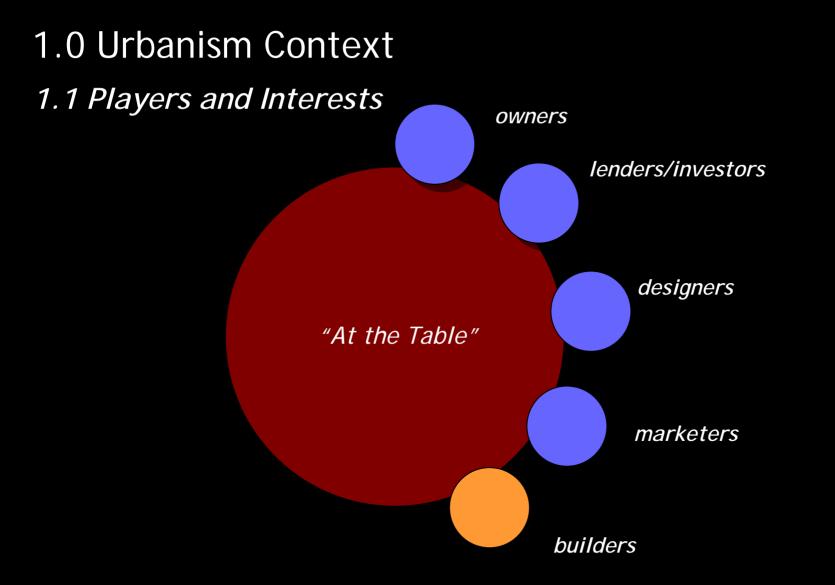




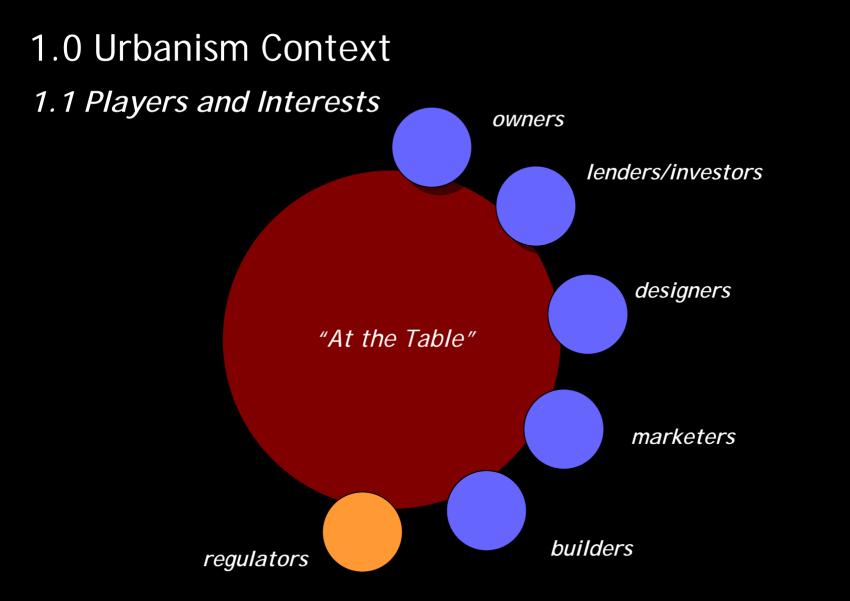




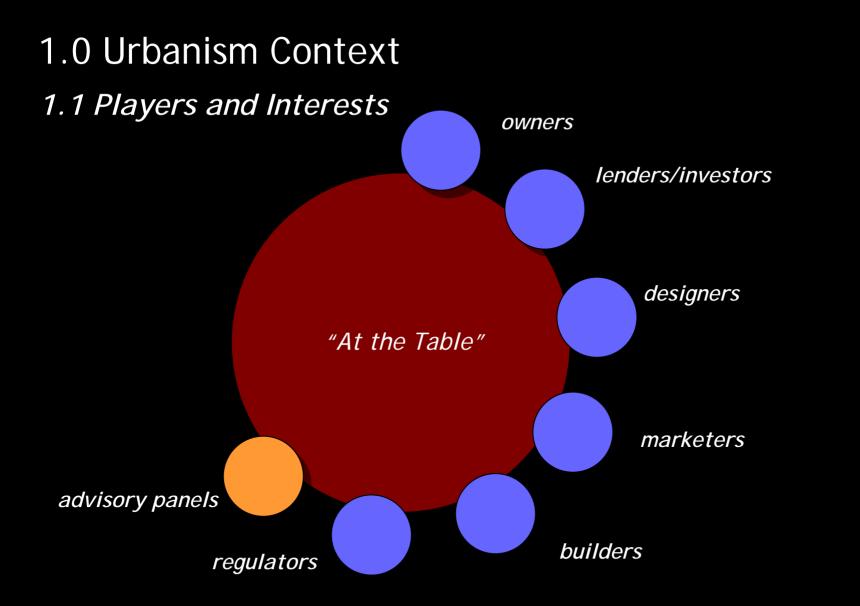









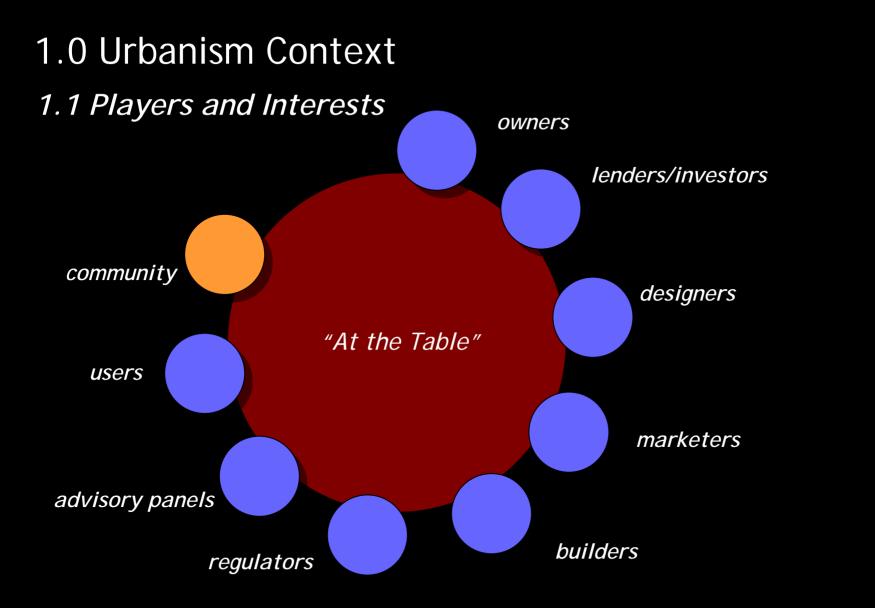













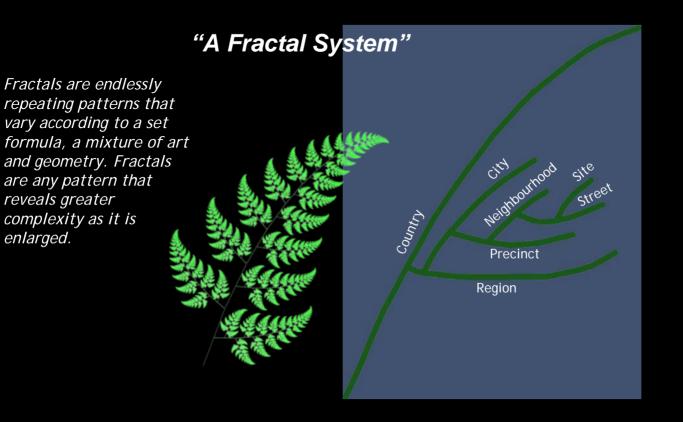






reveals greater

enlarged.























































































1.0 Urbanism Context*1.3 Urban Systems - Land Use*







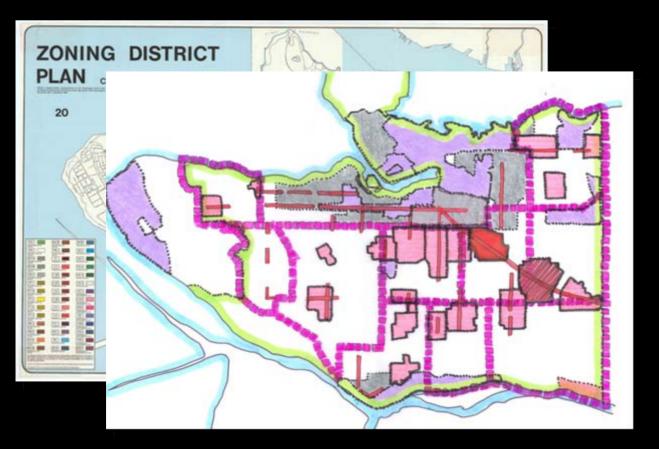








1.0 Urbanism Context*1.3 Urban Systems - Land Use*







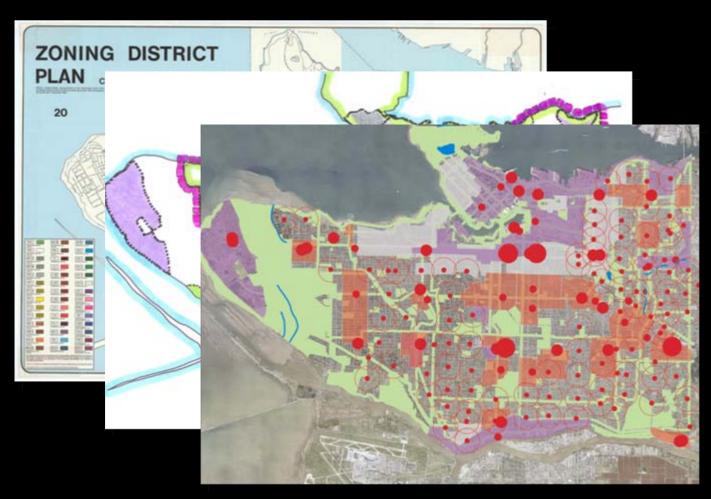








1.0 Urbanism Context*1.3 Urban Systems - Land Use*















1.0 Urbanism Context*1.3 Urban Systems - Movement*







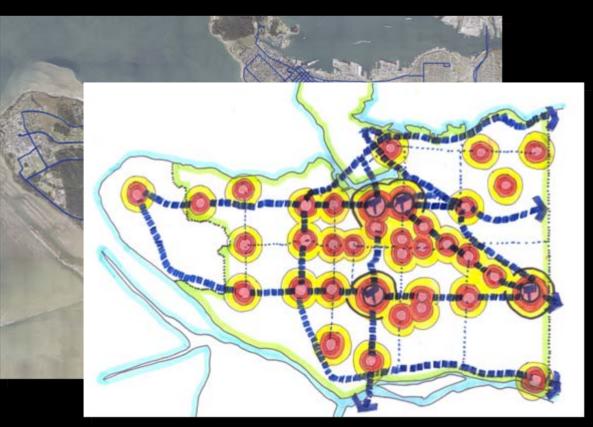








1.0 Urbanism Context*1.3 Urban Systems - Movement*







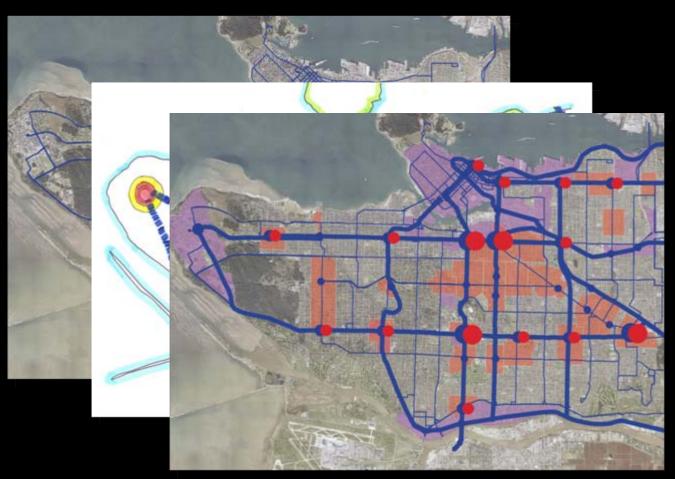








1.0 Urbanism Context*1.3 Urban Systems - Movement*







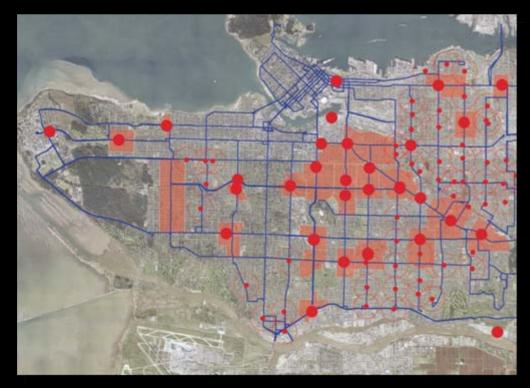








1.0 Urbanism Context*1.3 Urban Systems - Walking Proximity*















1.0 Urbanism Context*1.3 Urban Systems - Walking Proximity*







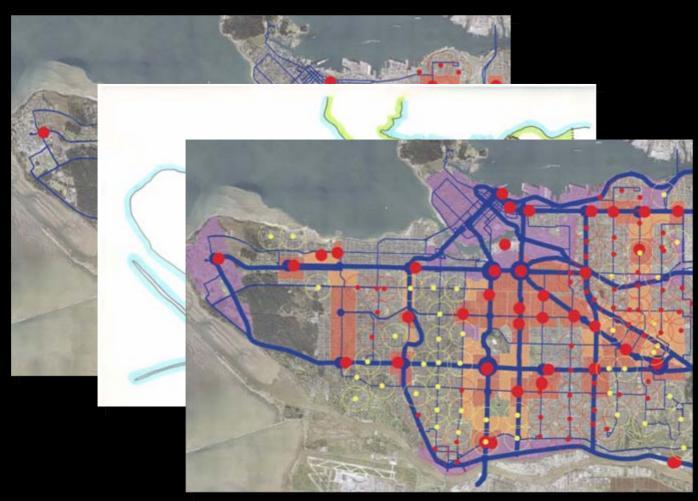








1.0 Urbanism Context*1.3 Urban Systems - Walking Proximity*















1.0 Urbanism Context*1.3 Urban Systems - Open Space*















1.0 Urbanism Context*1.3 Urban Systems - Open Space*















1.0 Urbanism Context*1.3 Urban Systems - Open Space*















1.0 Urbanism Context*1.3 Urban Systems - Composite*







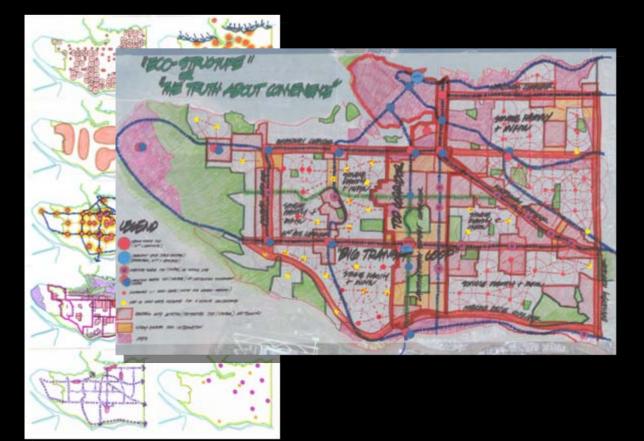








1.0 Urbanism Context*1.3 Urban Systems - Composite*















1.0 Urbanism Context*1.3 Urban Systems - Composite*















1.4 Urbanism Principles

- Compatibility and fit
- Neighbourliness
- Liveability
- Safety and security
- View protection
- Provision of open space
- Streets as public realm
- Heritage conservation
- Waterfront access
- Tree retention/replacement & site landscape













1.4 Urbanism Principles

Compatibility and Fit

- uses and impacts
- massing and form response
- contextual response
- urban design panel advice

















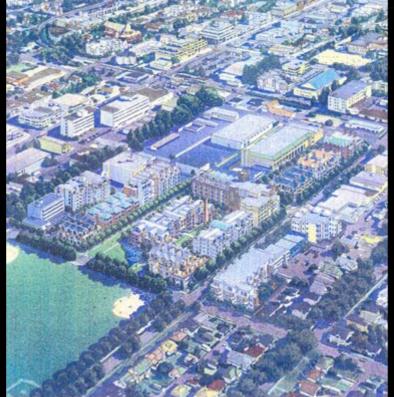


1.4 Urbanism Principles

Neighbourliness

- solar path & shadow <u>aspects</u>
- privacy
- neighbourhood input
- edges



















1.0 Urbanism Context*1.4 Urbanism Principles*

Liveability

- daylight quality
- acoustic performance

















1.0 Urbanism Context*1.4 Urbanism Principles*

Safety & Security

- parking garages
- lane interface
- alcoves
- Landscape
- CPTED


















1.0 Urbanism Context*1.4 Urbanism Principles*

View Protection

- public view analysis
- private view analysis

















1.4 Urbanism Principles

Provision of Open Space

- planning/VPB requirements @ 2.75 acres/1000
- programming



















1.4 Urbanism Principles

Streets as Public Realm

- existing conditions •
- engineering requirements
- special precincts
- unique opportunities





















1.4 Urbanism Principles

Heritage Conservation

- form of development
- architectural expression
- historical references including public realm
- Heritage Commission/GHAPC/CHAPC



















1.4 Urbanism Principles

Waterfront Access

- paths, edge development
- animation

















1.0 Urbanism Context*1.4 Urbanism PrinciplesTree Retention/Replacement & Site Landscape*



















1.0 Urbanism Context*1.5 Meaningful Advice - Arbutus Lands*

Location















1.0 Urbanism Context*1.5 Meaningful Advice - Arbutus LandsAerial View*







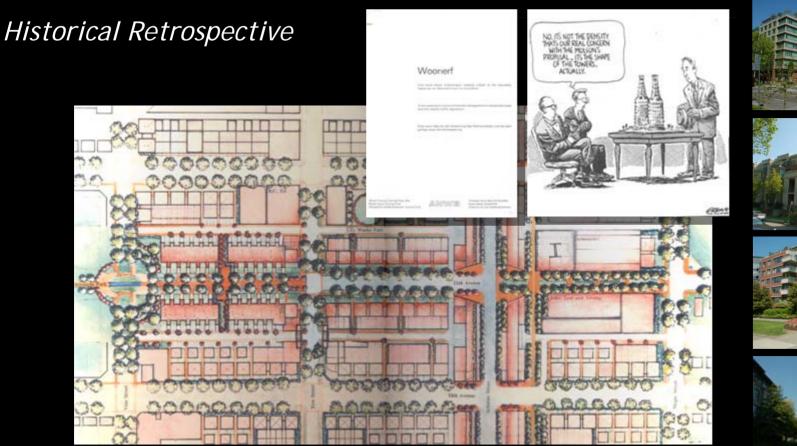

























1.0 Urbanism Context *1.5 Meaningful Advice - Arbutus Lands Historical Retrospective - greenway*







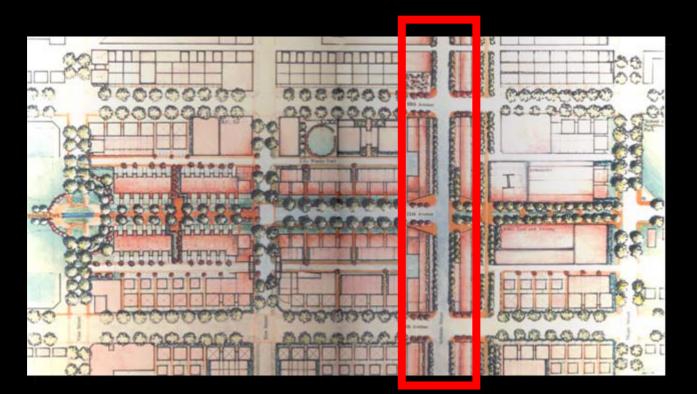








1.0 Urbanism Context *1.5 Meaningful Advice - Arbutus Lands Historical Retrospective - high street*







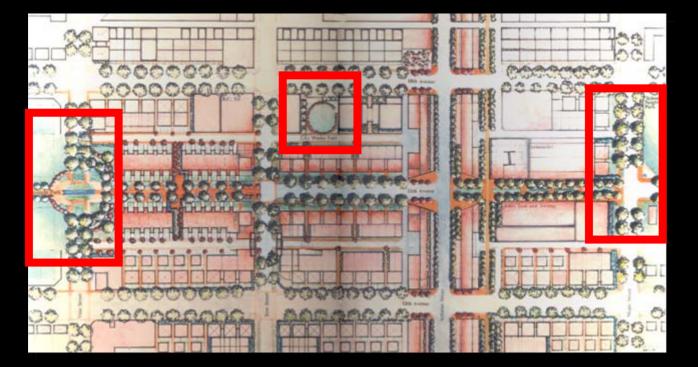








1.0 Urbanism Context *1.5 Meaningful Advice - Arbutus Lands Historical Retrospective - open space system*
















1.0 Urbanism Context *1.5 Meaningful Advice - Arbutus Lands Historical Retrospective - woonerf*







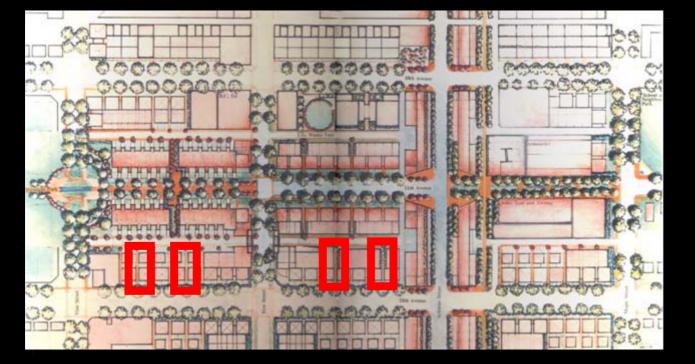








1.0 Urbanism Context *1.5 Meaningful Advice - Arbutus Lands Historical Retrospective - permeable frontage*







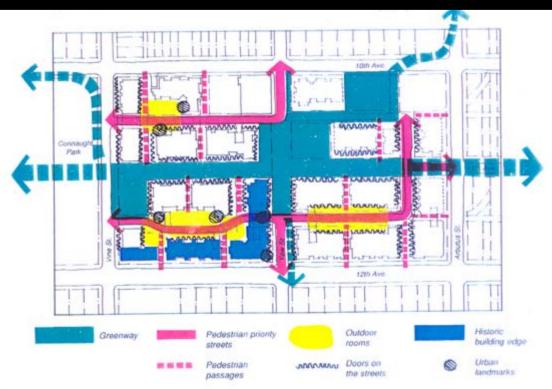








1.0 Urbanism Context*1.5 Meaningful Advice - Arbutus LandsOverall Urban Structure*







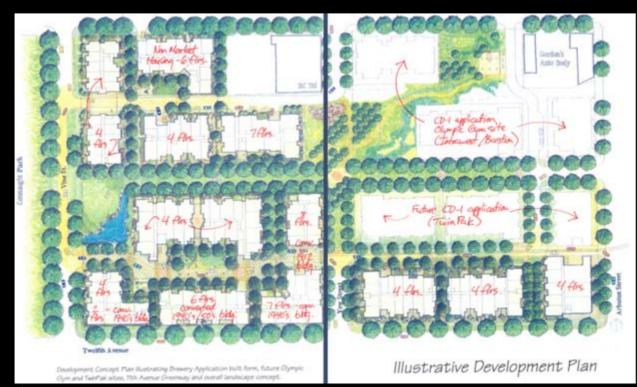








1.0 Urbanism Context *1.5 Meaningful Advice - Arbutus Lands Illustrative Development Plan*














































































































































































































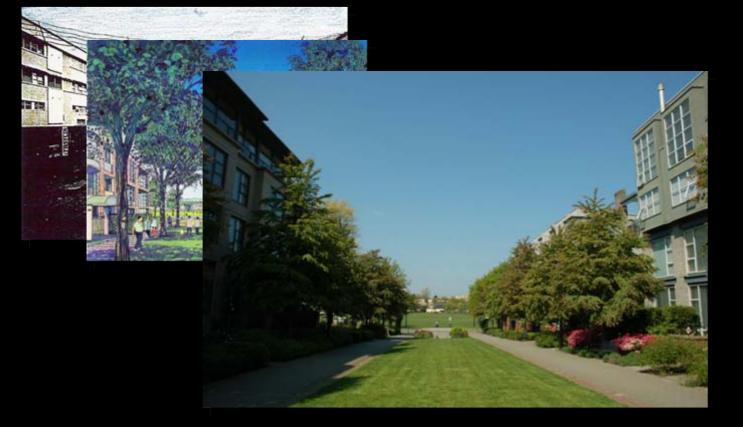








1.0 Urbanism Context *1.5 Meaningful Advice - Arbutus Lands Vision and Implementation*

















Southeast False Creek Policy Statement

Toward a Sustainable Urban Neighbourhood and a Major Park in Southeast False Creek





Adopted by Vancouver City Council, October 1999

City of Vancouver Planning Department









SCHEDULE A	
CITY OF VANCOUVER	
SOUTHEAST FALSE CREEK	
OFFICIAL DEVELOPMENT PLAN	






SOUTHEAST FALSE CREEK DESIGN CONSIDERATIONS Draft Considerations for the Private Lands

























SOUTHEAST FALSE CREEK ART MASTER PLAN City of Vancouver, BC

March 2007



















City of Vancouver Zoning and Development By-Lew Second Drive Control of the Contr

CD-1 (454)

Olympic Village By-law No. 9454 (deing a Byslaw to Amend By-law 3515, being the Zoning and Development By-law)

Effective April 17, 2007 (Amended up to and including By-law No. 2074, dated June 24, 2008)

Consolidated for Convenience Only



















Keen Engineering Co. Ltd.



















Southeast False Creek Phase 1 Energy Options Study: Synopsis

> Prepared by: Compary Resource Nanagement Ltd. 200 – 1200 Namitton St. Vincinum B.C

In Association with: Hotant Ears Planning Group Budy + Associator Architects Pottinger Gaberly Environmental Consultants

Prepared for:

Vi8 258

The Dity of Vancouver Engineering Sendox - 4" Reer Dity Kall 413 West 12" Are. Vancouver, B.C. 1971 Efe

Contact person:

Trent Berry, HRN Partner, Composi Resource Management U.E.

Telephone: (60x) 4x1-2875 Fax: (60x 6x1-2878

July 22, 2002
































MERGE CONSULTANCY REPORT Meiging the Environmental Plans for Southeast False Creek Transportation, Energy, Water and Waste and Urban Agriculture





In association with:

Harris Consulting Inc. Keen Engineering Co. Ltd. Hotson Bakker Architects Thomley BKG Consultants Inc.

July 2001


























2.0 The Creative Process Southeast False Creek and the 2010 Olympic Village















PRACTICING SUSTAINABLE URBANISM

Southeast False Creek, Vancouver, Canada





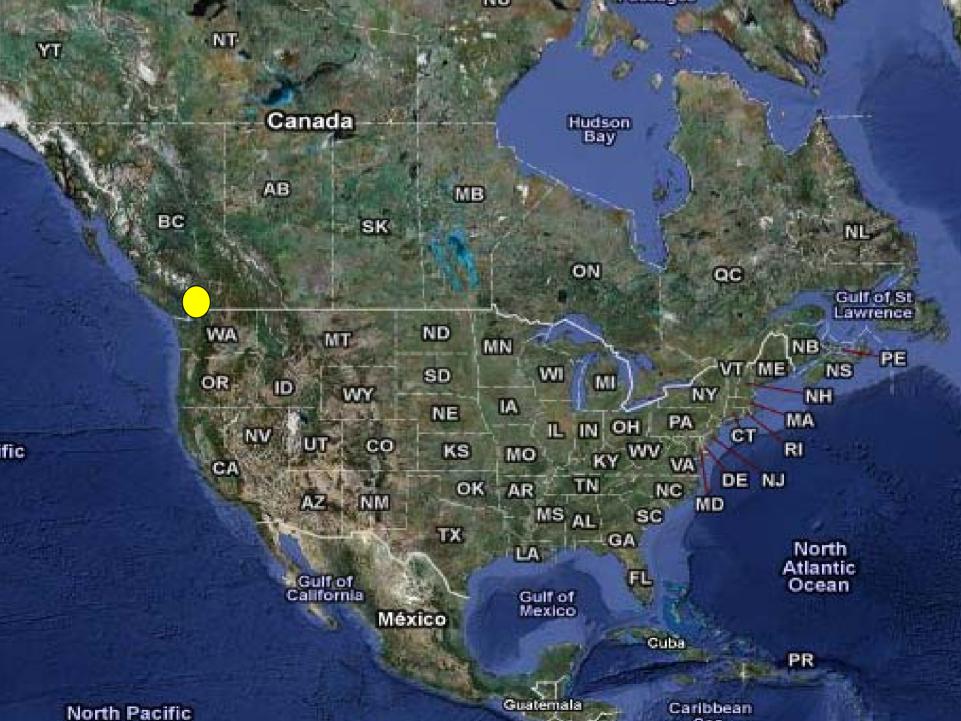




Historic preservation

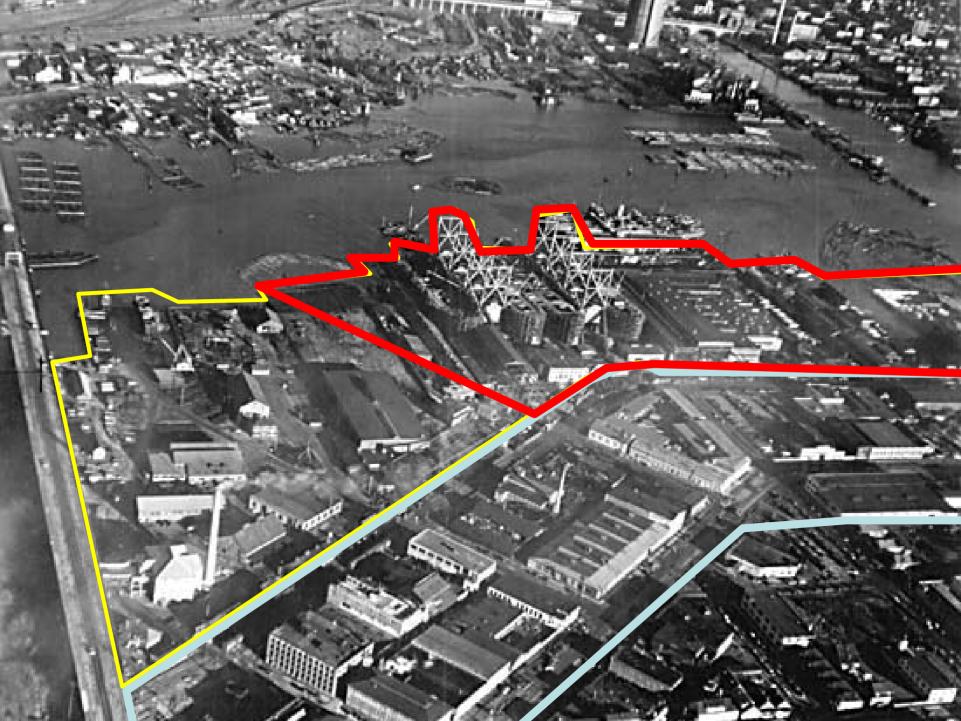


historic ecology











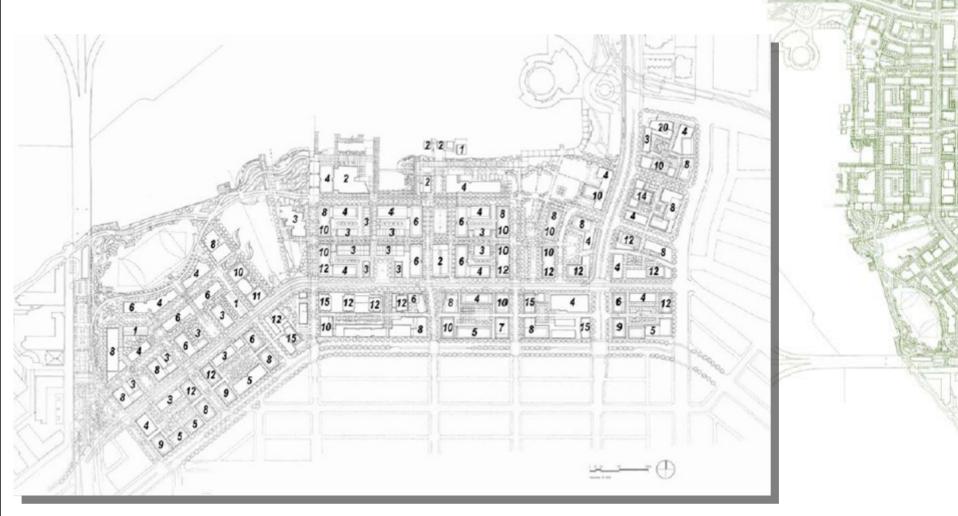








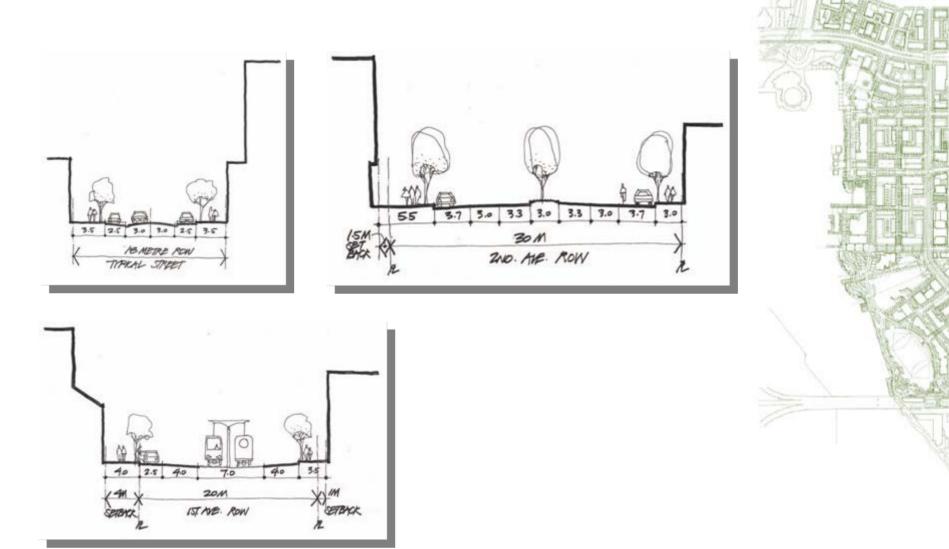
Ambient Scale





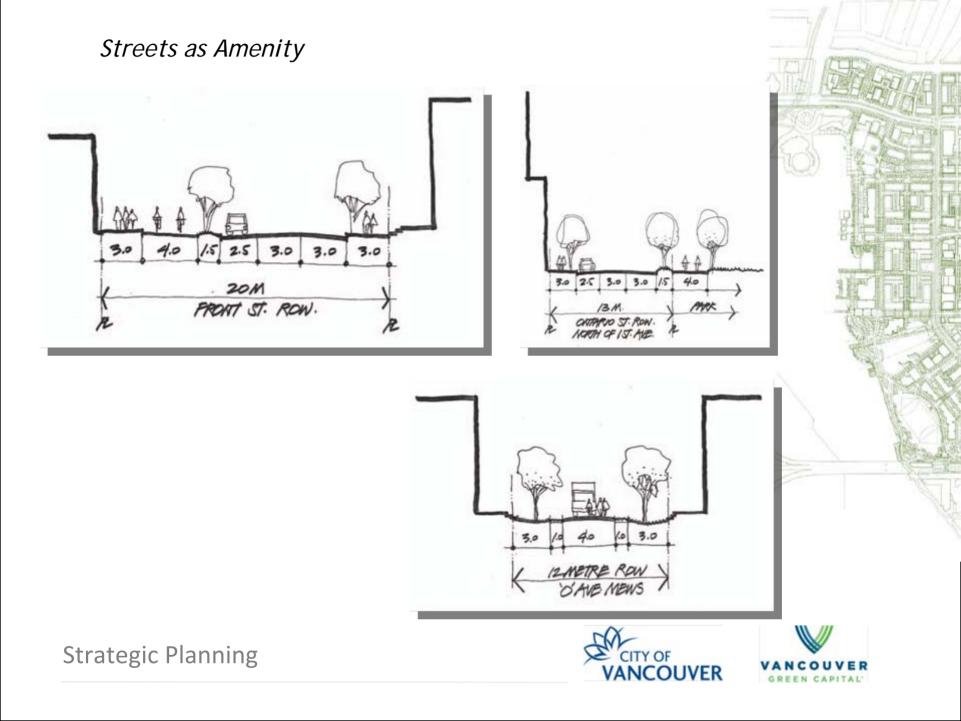


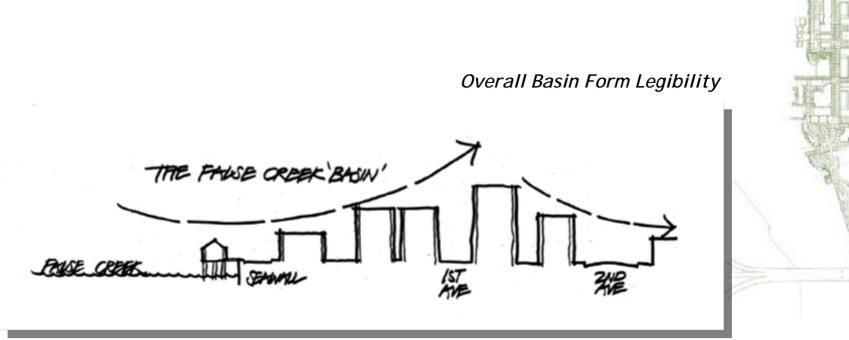
Streets as Amenity







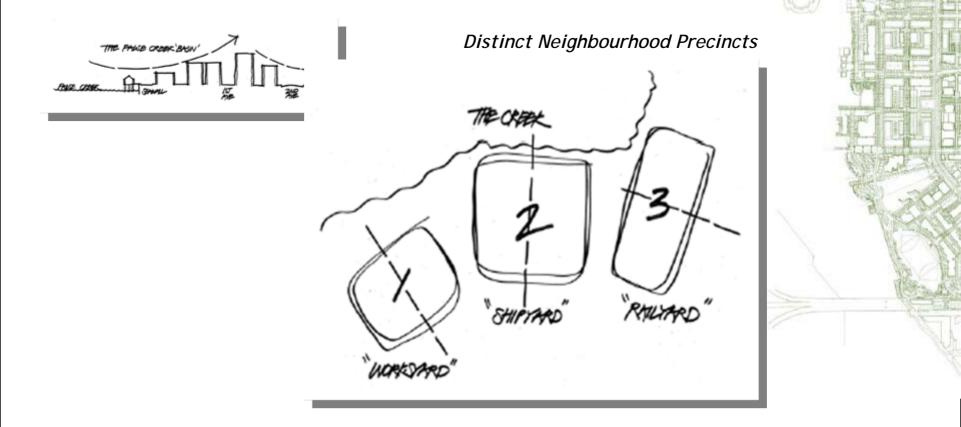




Practicing Sustainable Urbanism

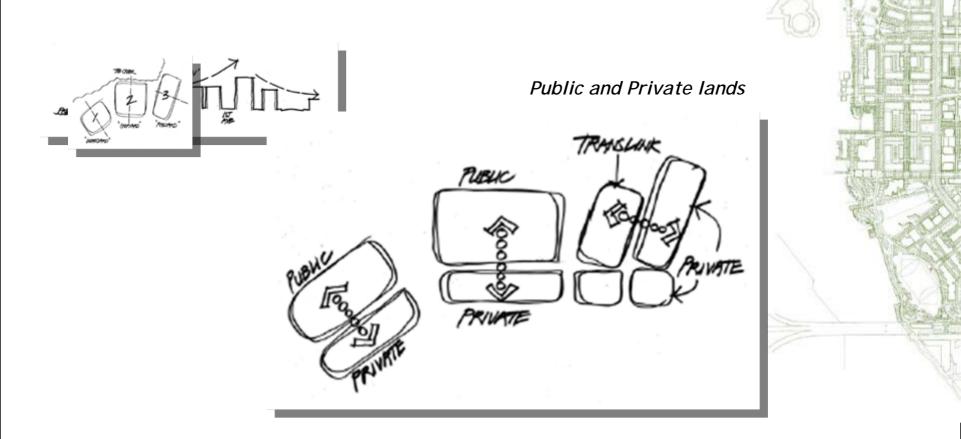






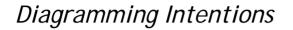


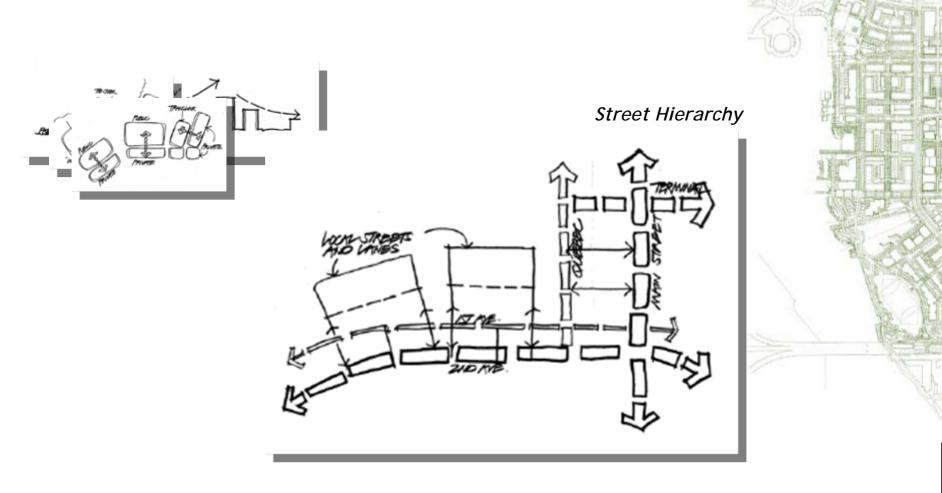








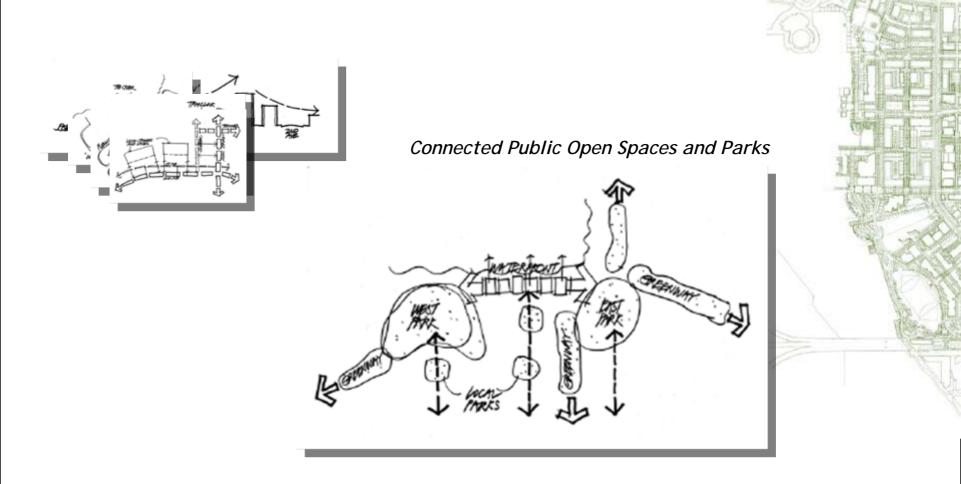








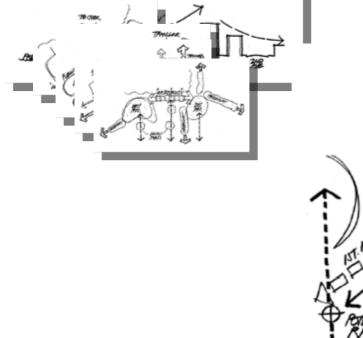
Official Development Plan Diagrams



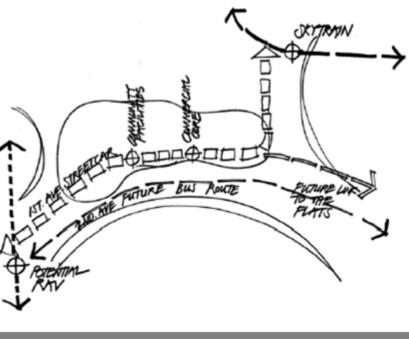




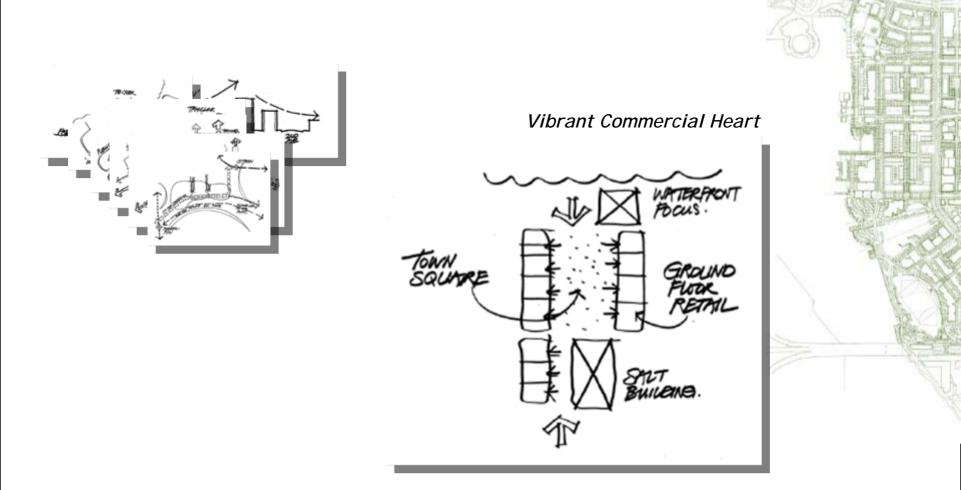
Official Development Plan Diagrams



Integrated Transit



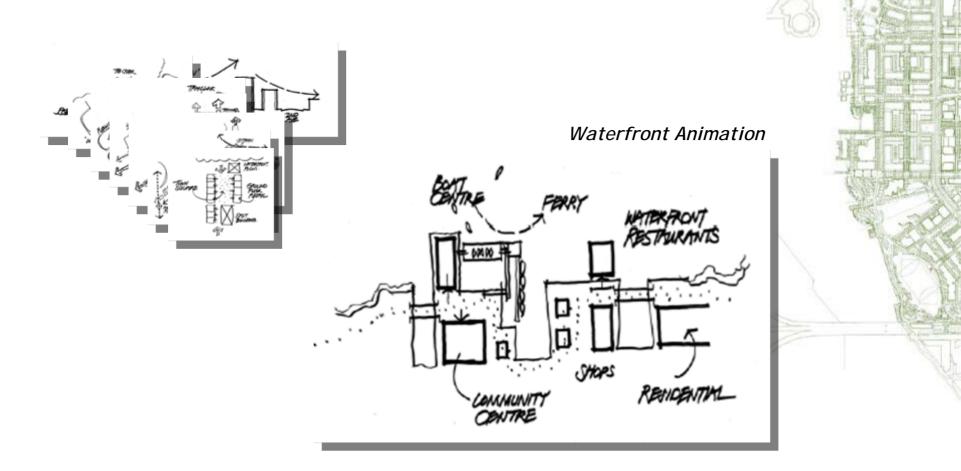




Practicing Sustainable Urbanism

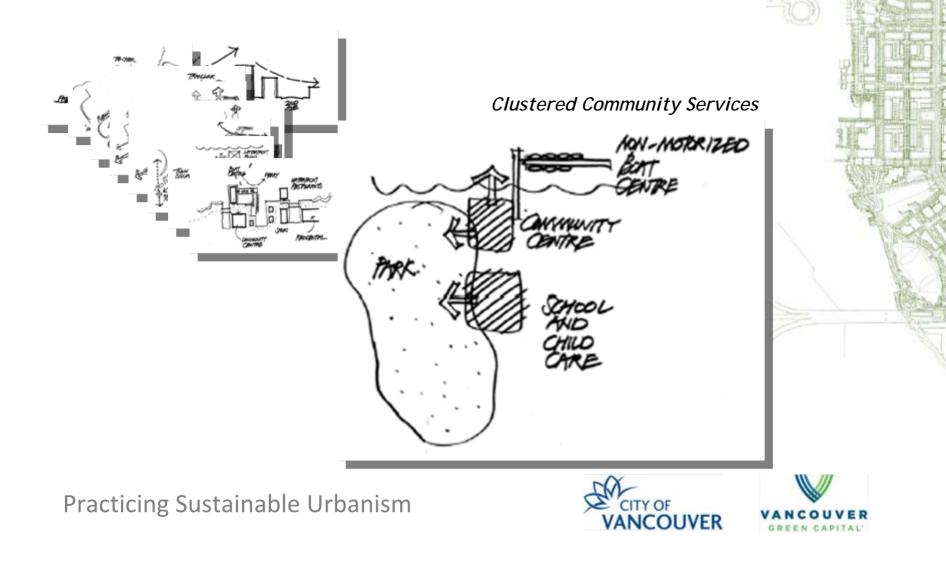


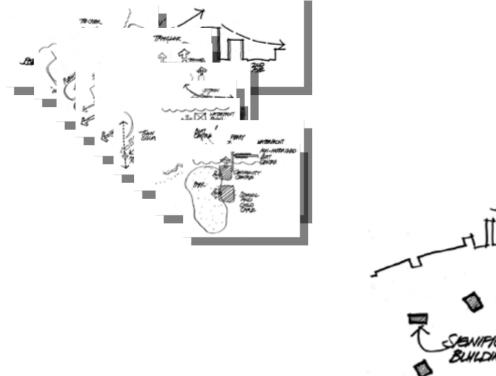


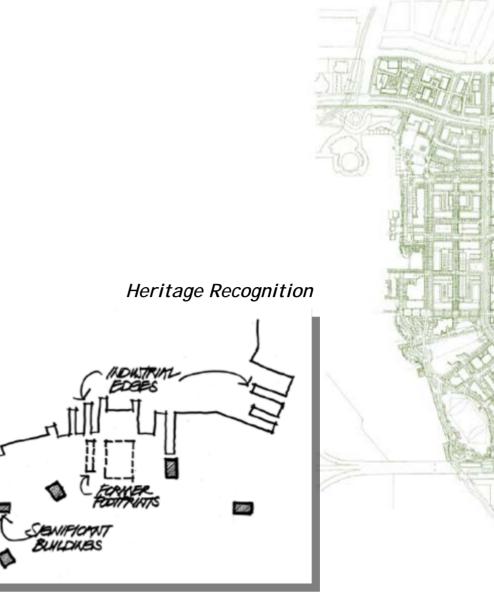






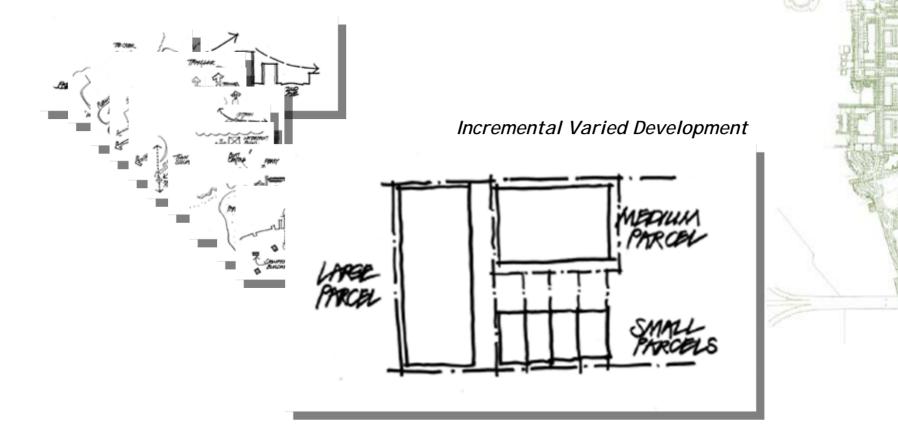






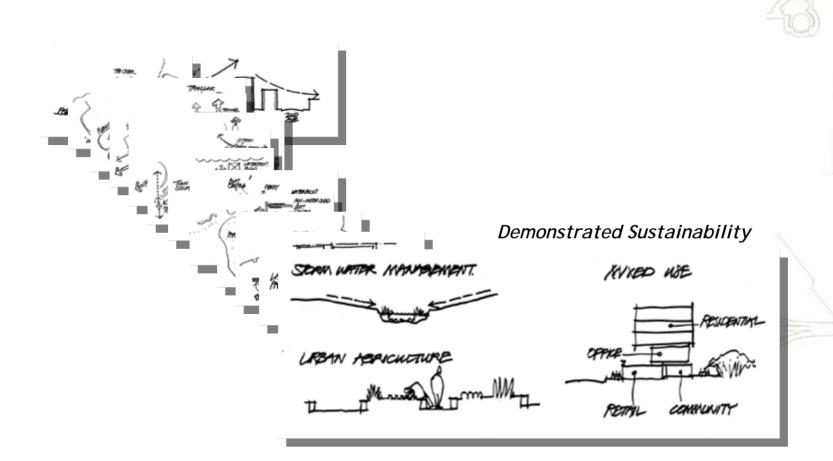
















Regulatory Tools

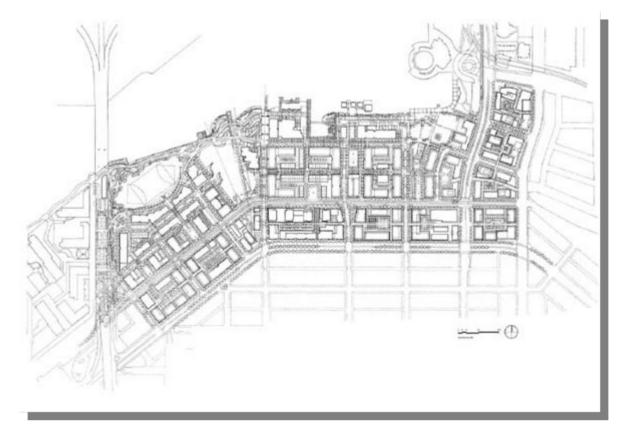






Official Development Plan Diagrams

Generic Illustrative Plan









Official Development Plan Diagrams Market Focused Illustrative Plan







Shipyards Precinct Plan / Olympic Village








Use, Density and Form of Development










Who are we?







A Creative Framework

PRIN

Ζ

U

-

S

MILLENIUM WATER - DESIGN PRINCIPLES

The following governing principles will inform the design of the buildings at the Olympic Village.

1 VERTICAL STREETS

-exposed circulation -social opportunity -useful stairs -view down to the street -view into the building -green edges to circulation

2 DAYLIGHT INSIDE

-daylight from two sides of each home, apartment or townhouse -daylight to as many rooms as possible -daylight to circulation

3 AIR THROUGH

-comer or through suites wherever possible -large or multiple opening windows -open comidors where possible

4 HORIZONTAL STREETS ABOVE GRADE -corridors with green edges where possible -suite entry doors with presence -corridors with davlighting where possible

5 RESPONSIVE BUILDING FACE

-solar screening on south and west sides -bigger windows on north sides -smaller windows or shading on bright sides -acknowledge different types of view -differences between bottom and top

USEFUL OUTDOOR TERRACES
 -space for table and chains
 -privacy control
 -integrated with unit layout

7 RESPONSIVE STREET LEVEL UNITS

-private street/public street response -east side/west side response

8 INTEGRAL AMENITY SPACES

-interior amenity spaces that are integrally connected to common outdoor

space

-amenity spaces are creatively designed

-amenity spaces are integrally associated with circulation and preferably

with vertical streets

-amenity spaces are the 'public plazas' of the interior circulation

9 VIEW FROM EVERY FLOOR

-every floor in every building should have a common outlook over outdoor green space in concert with common access to natural daylight

10 DAYLIGHT TO UNDERGROUND SPACES

-daylighting via skylights, stairs, and light wells should be provided to underground areas wherever possible





"Edge" Buildings







"Glue" Buildings







"Signature" Buildings







The Urban Fabric







Complex Urban Fabric





Enhancement of the Built Environment












Signature Buildings





Sewer Heat Recovery and Expressive Architecture









Enhancement of the Built Environment





Urban Wetland



Enhancement of the Natural Environment

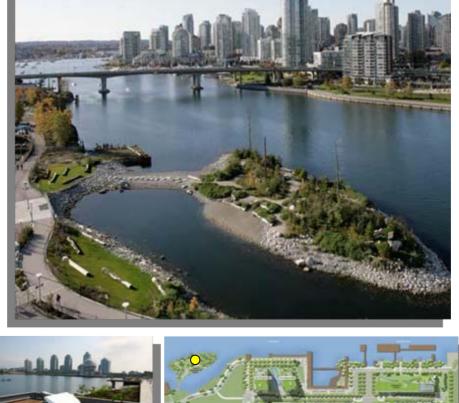




Habitat Island







Enhancement of the Natural Environment





Places for People









Enhancement of the Natural Environment





Repurposed artifact for family play





Enhancement of the Built Environment





Attention to Detail













The Heart of the Community





The Community Plaza

































































The Celebration of Place













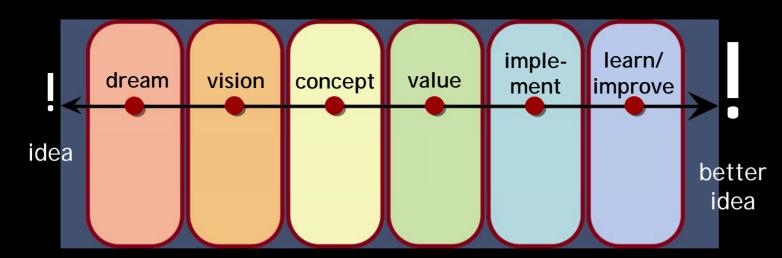
The Celebration of Place







3.0 Achieving Quality Idea to Better Idea








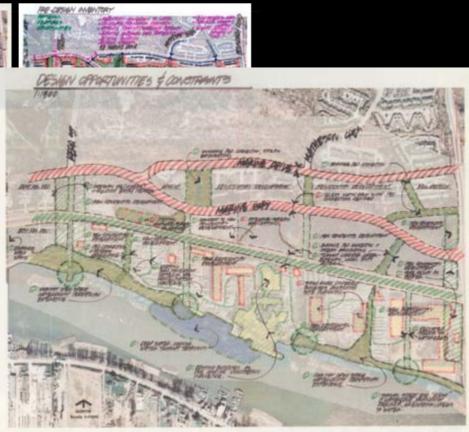






3.0 Achieving Quality Idea to Better Idea - Dream









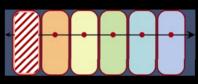








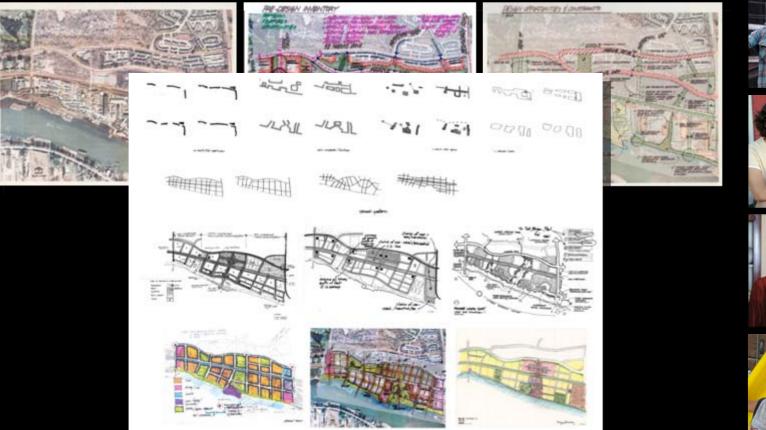








3.0 Achieving Quality Idea to Better Idea - Dream
















3.0 Achieving Quality Idea to Better Idea - Dream























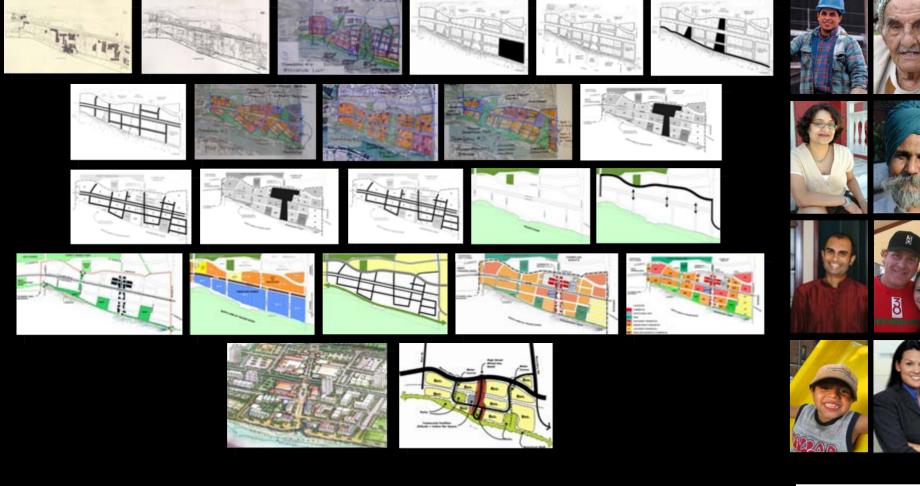








3.0 Achieving Quality Idea to Better Idea - Vision





3.0 Achieving Quality Idea to Better Idea - Vision















Idea to Better Idea



ment Plan





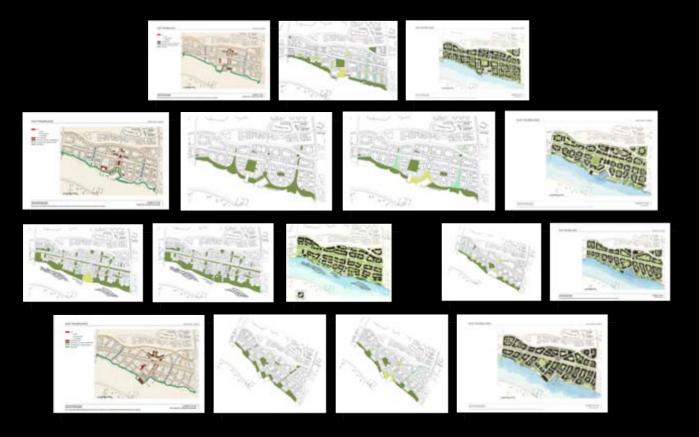








3.0 Achieving Quality Idea to Better Idea - Concept















3.0 Achieving Quality <u>Idea to</u> Better Idea - Concept













3.0 Achieving Quality Idea to Better Idea - Concept





3.0 Achieving Quality Idea to Better Idea - Concept





Idea to Better Idea









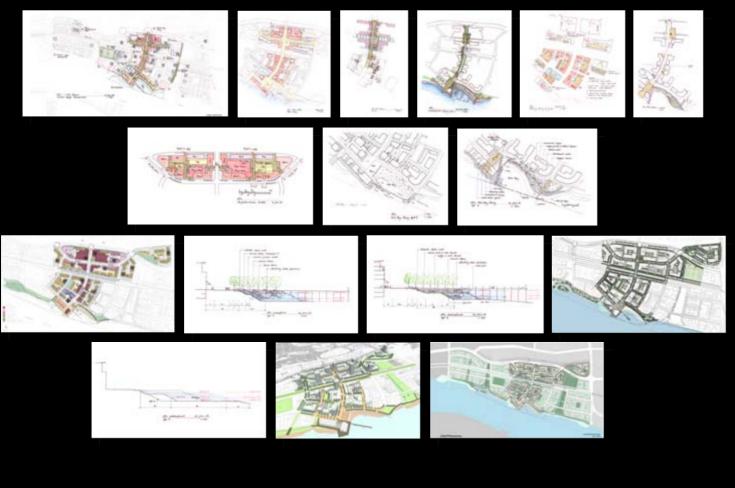








3.0 Achieving Quality Idea to Better Idea - Value















3.0 Achieving Quality Idea to Better Idea - Value







Idea to Better Idea - Value





Idea to Better Idea



- Formalized Building Permit
- Into the Field
















3.0 Achieving Quality Idea to Better Idea - Implement













3.0 Achieving Quality Idea to Better Idea - Implement









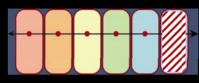






Idea to Better Idea


















3.0 Achieving Quality Idea to Better Idea - Better Idea














3.0 Achieving Quality Idea to Better Idea













3.0 Achieving Quality Towards Urbanism Excellence leadership/governance "Towards Authentic Urbanism Excellence"













Towards Urbanism Excellence















Towards Urbanism Excellence















Towards Urbanism Excellence

"Towards Authentic

Urbanism Excellence" leadership/governance

regulatory framework

best practices

systematic and site specific opportunities and innovation





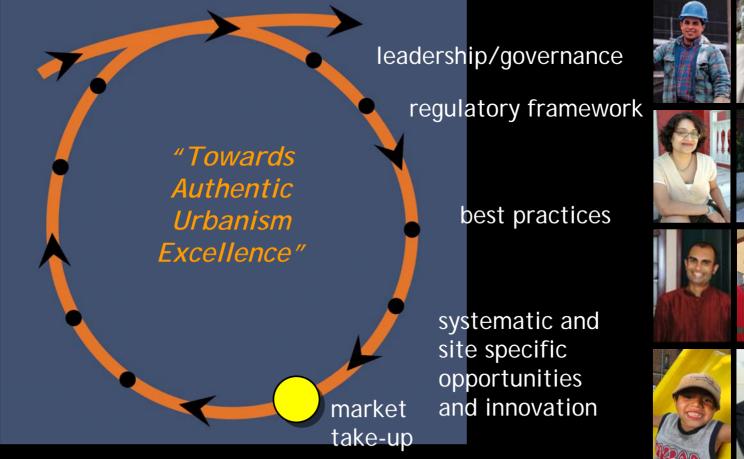








Towards Urbanism Excellence





Towards Urbanism Excellence







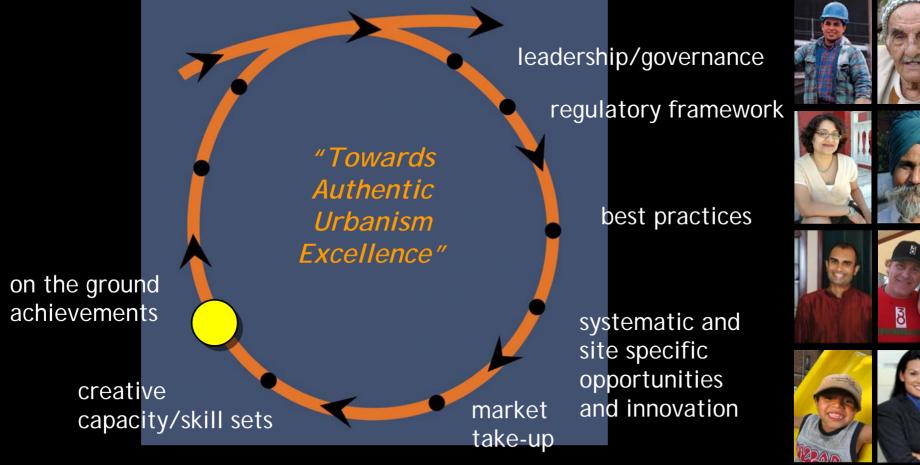








Towards Urbanism Excellence














3.0 Achieving Quality Towards Urbanism Excellence



"A perfect storm for urbanism quality"





3.0 Achieving Quality Awareness and Advocacy

> "urbanism quality"

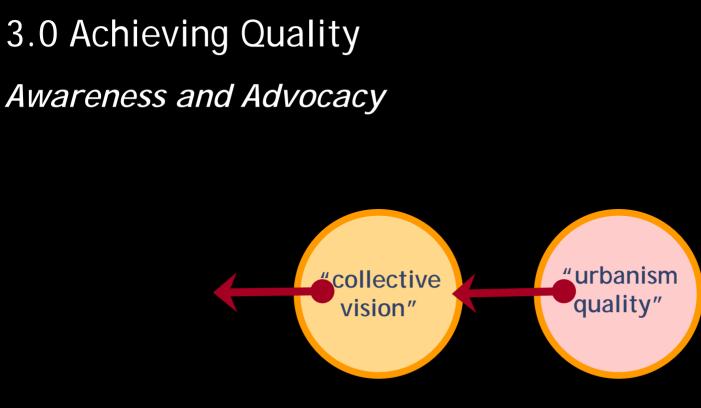






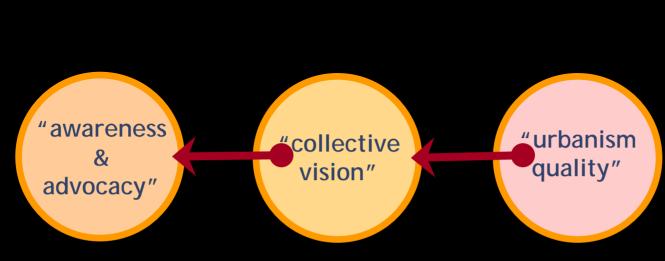












Awareness and Advocacy











